## The Devil's in the Detail

Clare Hamilton | Tauranga City Council



#### LGOIMA Request – 123 John Street – Big Issues





Hi Clare

We have received a LGOIMA request from the developer at 123 John Street. The developer is disputing the amount of time taken to issue the consent and the review process of the stormwater and flooding aspects of the application in particular. The developer has therefore requested the following:

- 1. All correspondence, notes or reviews relating to engineering at the time of resource consent.
- 2. A timeline of the consent process including time taken for engineering reviews along with who was involved.
- 3. Records of time spent on the application by the Development Engineer and Planner
- 4. All records of site visits undertaken.
- 5. Dates the consent was submitted, issued, drawings approved, engineering signed off and inspections undertaken.
- 6. An outline of the process currently undertaken when assessing consents against engineering requirements.

Could you please collate this and send it through by Wednesday next week.

Many thanks

LGOIMA Team



# RECORD KEEPING Transparency and accountability 57110852 57110853 57110854 Historical reference 57110823 57110825 Risk management Performance evaluation 57110805 Public trust and confidence



## PROCESS MAPPING

- Clarity and understanding
- Efficiency and productivity
- Consistency
- Training and onboarding
- Accountability and responsibility
- Performance measurement
- Compliance and standardization
- Customer service





## PROCESS MAPPING





#### Process

DevEng - Complete Infrastructure Referrals in MS Teams

#### Process

DevEng - Enter Time in Timesheet

#### Process

DevEng - Entering chargeable (only) time into C4C SAP

#### Process

DevEng - Process a Bond Request

#### Process

DevEng - Review Resource Consent in C4C SAP

#### Process

DevEng - Review s223/224 Application in C4C SAP

#### Process

DevEng - Undertake Pre-Application Review

#### Process

DevEng - Review Resource Consent

#### Process

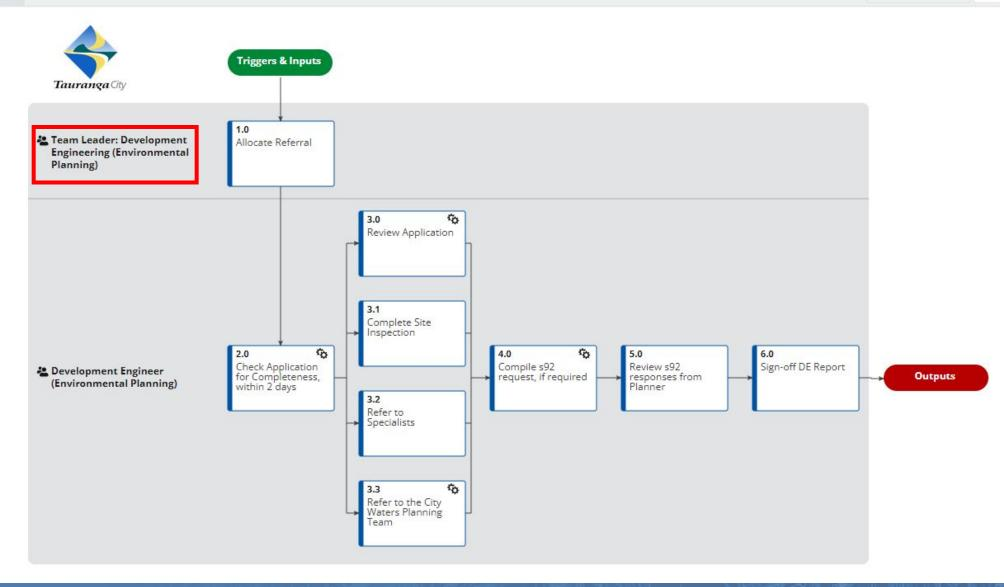
DevEng - Review s223/224 Application



Мар

Procedure

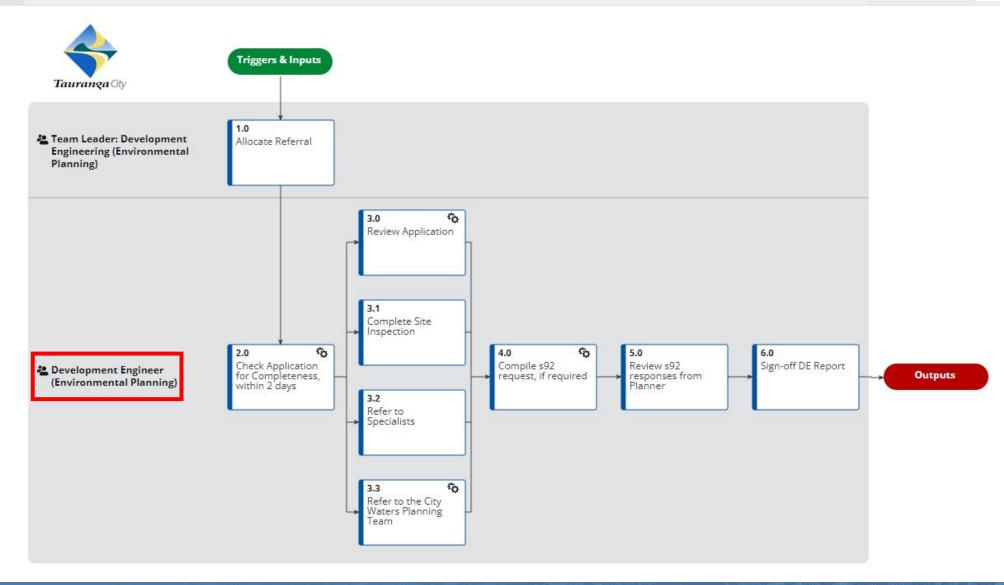






Procedure



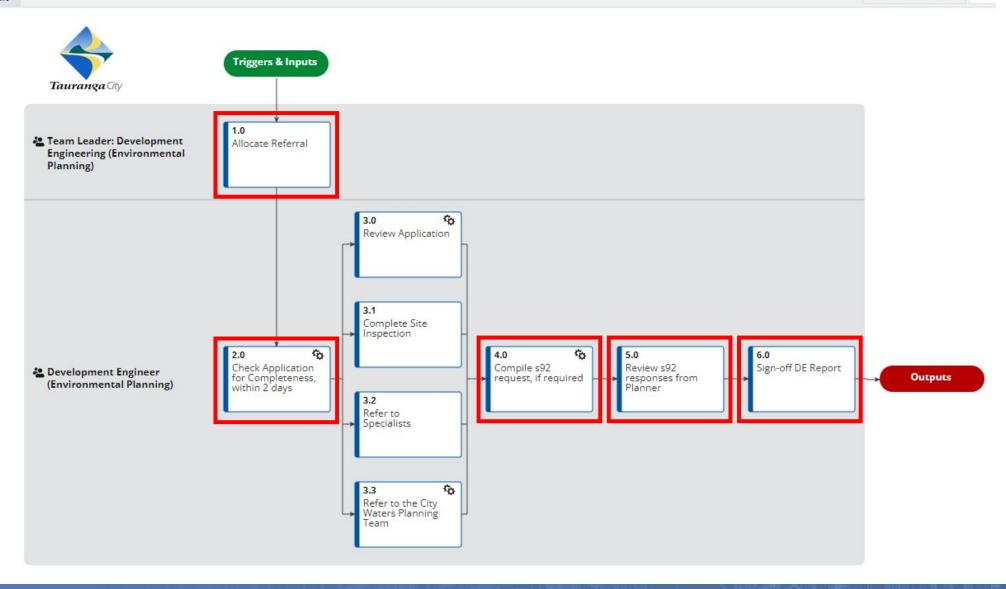




Map

Procedure



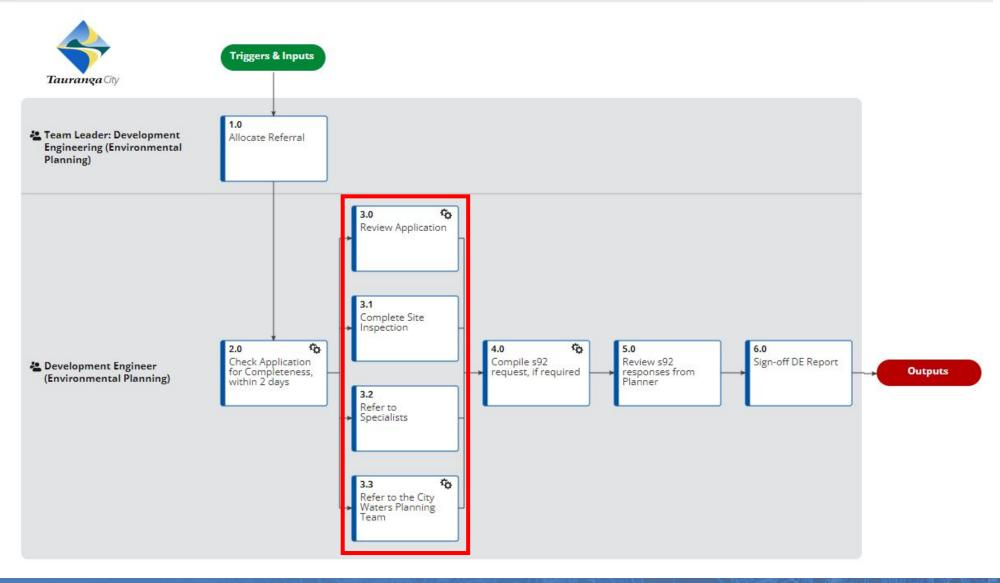




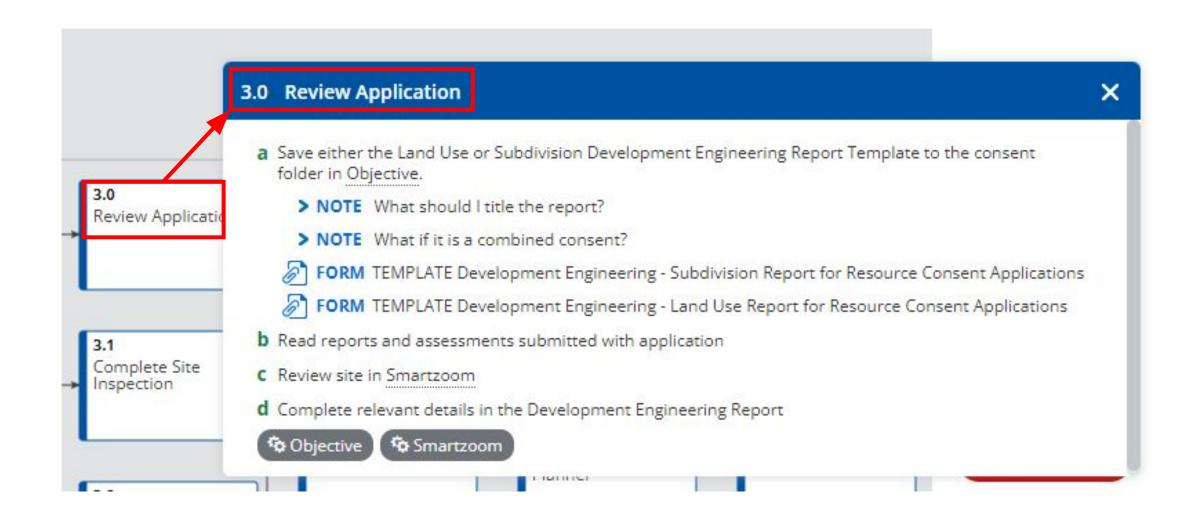
Мар

Procedure

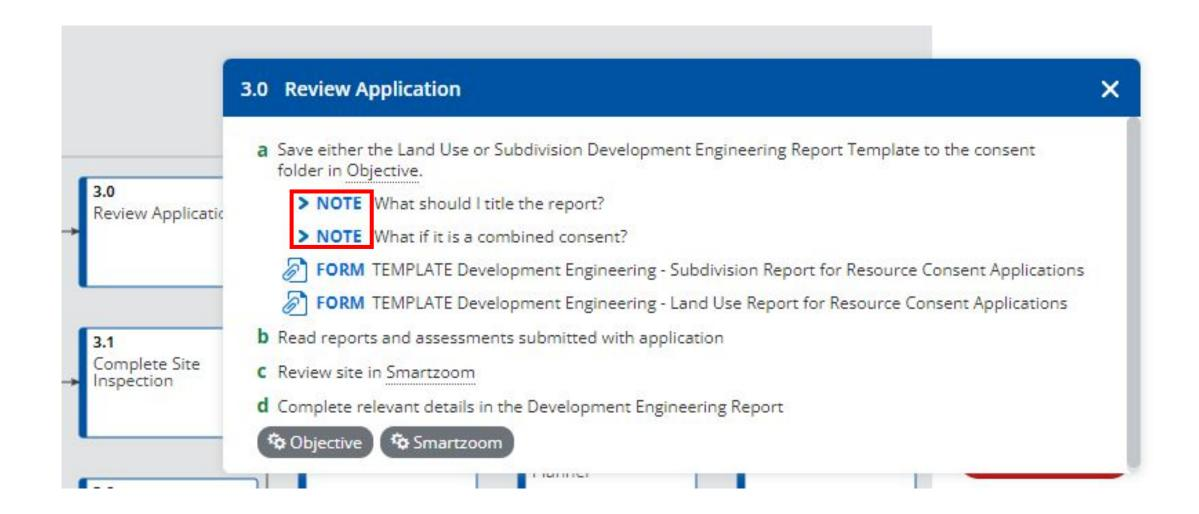








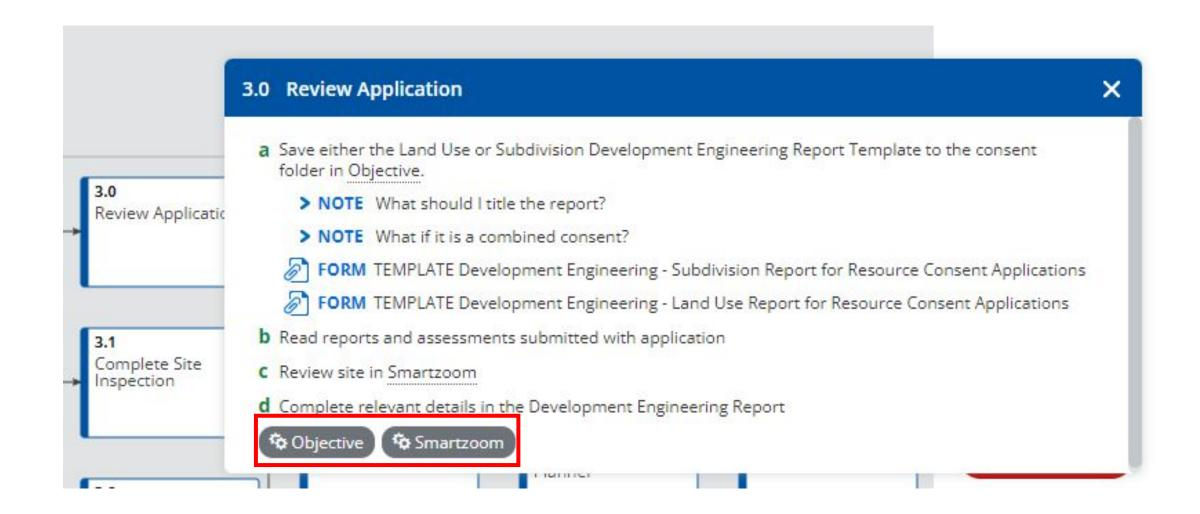












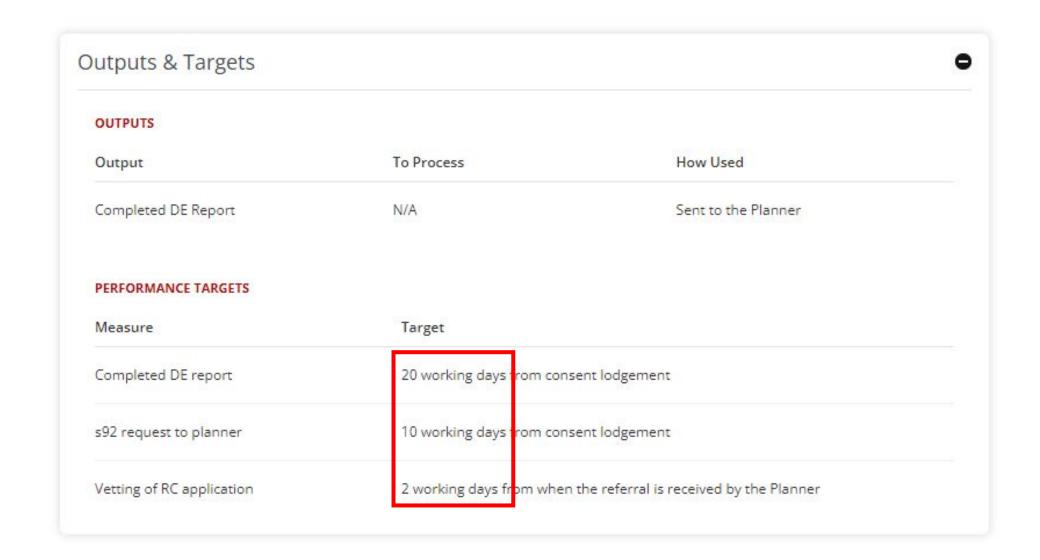


## 3.1 Complete Site Inspection × a Inform the planner of your intention to undertake a site visit. Attend with planner when possible. b Book a pool vehicle using Smartrak ▲ NOTE How do I book a pool vehicle? Follow 'Booking a Pool Vehicle' Process PROCESS Book a Pool Vehicle in SmartTrak C Undertake site visit, ensure the applicant is notified of date and time of site visit > NOTE What if the applicant is not available at the time of the site visit? d Complete RC Site Inspection section in DE report

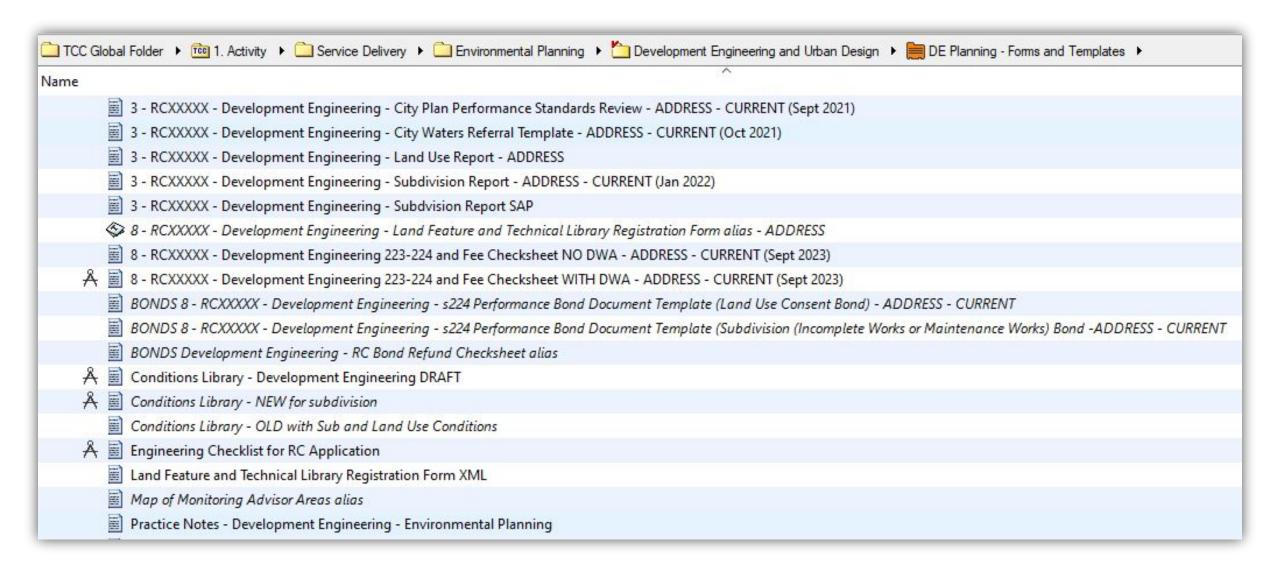


Output	To Process	How Used
Completed DE Report	N/A	Sent to the Planner
PERFORMANCE TARGETS  Measure	Target	
Measure		cont lodgement
	Target  20 working days from cons	sent lodgement











- City waters Keterral le ing - Land Use Report - ADI ing - Subdivision Report - A ing - Subdivision Report SAI



223-224 and Fee Checksheet



Conditions Library - Development Engineering DRAFT

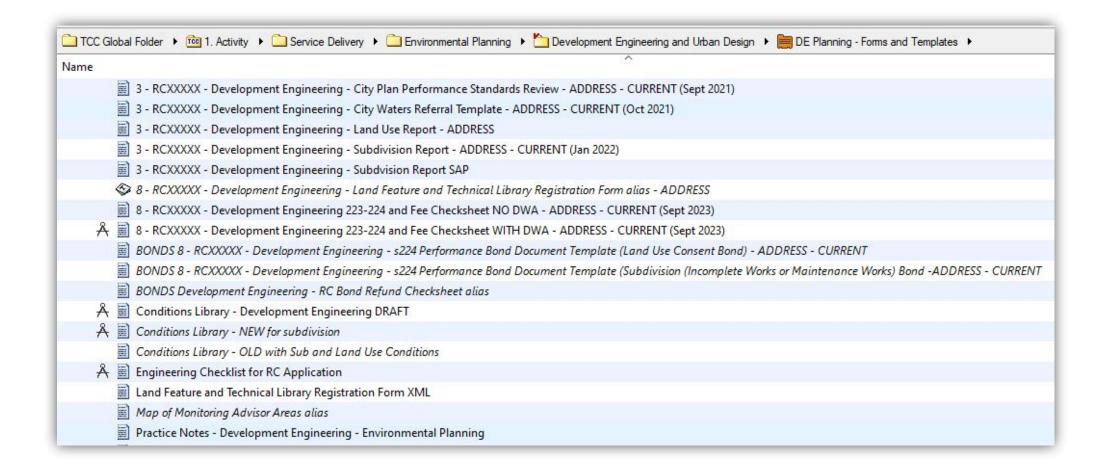
Conditions Library - NEW for subdivision



s224 Performance Bond Document Template (Land Use Consent Bond) - ADDRESS - CURRENT

s224 Performance Bond Document Template (Subdivision (Incomplete Works or Maintenance Works) Bond







1. D	escribe the proposed activity:			
[0	MainTicketDescription]			
	Reasons for referral ( <u>e.g.</u> servicing, flood hazard, geotechnical): Click or tap here to enter text.			
	. Have all appropriate reports been hoose an item.	n provided with the application?		
R	eports provided:			
	Geotechnical Report			
	Stormwater Report			
	Services Report			
	Flood Report			
	Coastal Report			
	FHPA Report			
	Other: Click or tap here to enter to	ext.		
If	'No' – Discuss with DE about return	ing the application.		
	E provide comments below if there	is potential for a return:		
C	lick or tap here to enter text.			
4.	Specific Questions:			
1	Planner Question	DE Response		
10		*		
-		2		
1		8'		

#### 2. Associated Land Use Consent - Choose an item.

If the application does not have an associated land use consent for DE comment <u>e.g.</u> building in a flood prone area mark the section as 'Not Applicable' and collapse section.

Only consent triggers that relate to the DE referral should be listed here.

Use this table to list the City Plan rules applicable to the land use application. The referral from the Planner should identify what rules you are required to assess against. You can add additional rows by hovering over the bottom left of the table and clicking the + sign or hitting tab from the bottom right cell.

Rule	Planner Comments	DE Comments	
		2	Į,
			55
			b
3			

#### OPTIONAL ADDITIONAL COMMENTS - ASSOCIATED LAND USE CONSENT



lc	Planner Referral			
	Describe the proposed activity:			
	[MainTicketDescription]			
	. Reasons for referral ( <u>e.g.</u> servicing, flood hazard, geote Click or tap here to enter text.	Reasons for referral ( <u>e.g.</u> servicing, flood hazard, geotechnical): Click or tap here to enter text.		
	<ol> <li>Have all appropriate reports been provided with the Choose an item.</li> </ol>	ne application?		
	Reports provided:			
	☐ Geotechnical Report			
	☐ Stormwater Report			
	☐ Services Report			
	☐ Flood Report			
	☐ Coastal Report			
	☐ FHPA Report			
	$\square$ Other: Click or tap here to enter text.			
	If 'No' – Discuss with DE about returning the application	on.		
	DE provide comments below if there is potential for a	return:		
	Click or tap here to enter text.			
	4. Specific Questions:			
	Planner Question DE Res	ponse		
	8			

#### 2. Associated Land Use Consent - Choose an item.

If the application does not have an associated land use consent for DE comment <u>e.g.</u> building in a flood prone area mark the section as 'Not Applicable' and collapse section.

Only consent triggers that relate to the DE referral should be listed here.

Use this table to list the City Plan rules applicable to the land use application. The referral from the Planner should identify what rules you are required to assess against. You can add additional rows by hovering over the bottom left of the table and clicking the + sign or hitting tab from the bottom right cell.

Rule	Planner Comments	DE Comments	
		4	

#### OPTIONAL ADDITIONAL COMMENTS - ASSOCIATED LAND USE CONSENT



### Contents

1.	Planner Referral	2
2.	Associated Land Use Consent - Choose an item	
3.	General	
4.	Site Inspection	4
5.	Certificate of Title	4
6.	Servicing	4
7.	Vested Infrastructure - Choose an item.	
8.	Natural Hazards - Choose an item	7
9.	Asset Manager Referrals - Choose an item.	8
10.	Further Information Requests	9
11.	Conclusion	g
APP	PENDIX A – Asset Manager Referrals - Choose an item	11
٧	WATERS: Choose an item.	11
S	STORMWATER: Choose an item	12
٧	WASTEWATER: Choose an item.	12
APP	PENDIX B — Performance Standard — Stormwater - Choose an item	14
APP	PENDIX C – Performance Standard – Wastewater - Choose an item	17
APP	PENDIX D — Performance Standard — Water - Choose an item	19



## Certificate of Title..

#### 5. Certificate of Title

 Is there anything on the <u>CoT</u> relevant to the application? (<u>consent</u> notices, BRLs, designated building platform etc)

Choose an item.

If 'Yes' – Provide detail below on what they are and how they have been addressed in the application (include reference numbers were possible):

Click or tap here to enter text.

2. Have existing easements been shown on the scheme plan?

Choose an item.

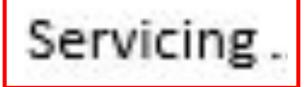
3. Are proposed easements correct?

Choose an item.

4. Are Asset Managers happy to accept any proposed easements in gross?
Choose an item

#### OPTIONAL ADDITIONAL COMMENTS - CERTIFICATE OF TITLE





#### 6. Servicing

1. How is the existing land serviced?

Sewer	Stormwater	Water	
Choose an item.	Choose an item.	Choose an item.	

2. How is the development proposed to be serviced?

Sewer	Stormwater	Water
Choose an item.	Choose an item.	Choose an item.

Has this been adequately addressed in the application <u>e.g.</u> specific design provided, soakage tests provided? Provide detail:

Choose an item.

Click or tap here to enter text.

3. Does Council infrastructure have adequate capacity to service the development (see table below)?

Choose an item.

For residential proposals use the following criteria for capacity assessments (water and stormwater to come):

Check the box if the proposal complies with the criteria – all check boxes under the relevant column must be checked for approval to be given.

WASTEWA	TER			
No. of Dwellings	< 3 (< 0.1 l/s)	4 - 20 (≥ 0.1 l/s or < 0.7 l/s)	21 − 60 (≥ 0.7 l/s or < 2 l/s)	> 60 (≥ 2 l/s)
Criteria	☐ Within living	☐ Within living zone?	☐ Within living zone?	Referral to be sent to
	zone?	Connects to trunk main OR capacity maps have < 15 l/s existing PWWF?	Capacity maps have < 15 l/s existing PWWF including loads for: Proposed Development Application, Approved Connections (identified from the	City Waters and City Waters Planning for comment.



## Vested Infrastructure

#### 7. Vested Infrastructure - Choose an item.

If the application does not propose vested infrastructure mark the section as 'Not Applicable' above and continue to next section.

If 'Yes' complete appendices to detail compliance with the relevant performance standards.

Tick appendices that apply below:

☐ Appendix B – Stormwater (12B)

☐ Appendix C – Wastewater (12C)
☐ Appendix D – Water (12D)

Holding 'ctrl' and clicking on the appendix above will take you to that location in the document

 Does the applicant confirm the IDC will be used as a means of compliance? Choose an item.

If 'No' detail non-compliances below:

Non-compliance	Is an IDC departure required?	Approved by Asset Manager	Date
	Choose an item.		Click or tap to enter a date.
	Choose an item.		Click or tap to enter a date.

Ensure IDC departure applications are recorded in Objective and included in consent conditions.

Will there be any infrastructure required within a Structure Plan Area? Structure Plan Maps

Choose an item.

If 'yes', please provide detail (works will need to be competitively tendered in accordance with the policy):

Click or tap here to enter text.

 Are reserve designation correct for recreation, accessway, wastewater and stormwater in accordance with TCC's Land Classification Guidelines? Not applicable.

Choose an item.

Provide detail:



## Natural Hazards

2	Matura	Hazards	- Choose	an item

1. Select all natural hazards that are applicable to the site:

NATURAL HAZARD		TWL	Required FFL	HOW IS THIS ADDRESSED IN THE APPLICATION? (Include details on proposed mitigation where necessary)
ERC	OSION			
	CERZ			
	50 year ERZ			
	100 year ERZ			is .
	Inner Harbour &			
	Open Coast		0	3
FLC	OODING FROM RAII	NFALL		
	Future			h
	reassessment			
	area			
	Flood plain		10	> 5
	Major OLFP		CQ.	10
	Minor OLFP			
	Flood prone	Ÿ	97	3
	area >300mm			
	Flood prone		67	
	area <300mm			
HA	RBOUR INUNDATIO	ON		
	2130 1% 1.25m			
	(1.05m NZVD)			
	SLR			20
SLC	PES			
	4:1		20	3
	3:1			
	2:1			l'
	Slope > 20 deg		8.	14
	Relic slip (on			
	property)		0	2
	Relic slip (within			
	150m of			
	property)			

	Choose an item.
	Name: Click or tap here to enter text.
	Consultancy: Click or tap here to enter text.
	Is this category of geo-professional suitable to sign off the geotech report given the level of hazards identified on site in the above table?
	(See IDC DS-10 Appendix B.5 for what each category can review)  Choose an item.
	onoone annean.
3.	Does the Geotechnical Assessment Report adequately cover solutions to avoid, remedy or mitigate the issues associated with the geotechnical hazards?
	Choose an item.
i.	What earthworks are proposed?
	□ Not Applicable
	☐ For servicing only
	☐ Retaining walls
	☐ Retaining walls greater than 1.5m and/or surcharged
	☐ Engineered fill
· .	Is the site identified as having any of the following?
	☐ Compressible soils
	☐ Peat deposits
	□ Peat
	☐ Specific design foundations
	☐ Uncertified fill
	If any of the above are identified have these been addressed in the application?
	Choose an item.
	Provide detail:
	Click or tap here to enter text.
j.	Is there any evidence of slippage, subsidence, or poor bearing capacity?
	Choose an item.
	If 'yes' provide detail:
	Click or tap here to enter text.





## Site Inspection.

### 4. Site Inspection

1. Date of inspection:

Click or tap to enter a date.

2. Description of site and any notable features:



APPENDIX A – Asset Manager Referrals - Choose an item
WATERS: Choose an item
STORMWATER: Choose an item
WASTEWATER: Choose an item



GENERAL INFORMATION			
RC number			
Address			
Development Engineer assigned	Choose an item.		
Date sent	Click or tap to enter a date.		
Description of Proposal			
General DE Comments (Can include IDC non-			
compliances)			
Objective Link to folder			

#### WATERS: Choose an item.

Standard Questions	Date	DE Comments	Date	City Waters Comments (include any further information requests)
Is there capacity within the network for the				
development?				
Where <u>vested infrastructure is</u> proposed are				
you happy to accept vesting?				
Are any upgrades required to service the				
development?				
Where land is proposed to be vested are you	2		1	
happy to accept this land?				
Specific Questions	Date	DE Comments	Date	City Waters Comments (include any further information requests)
Relevant Document Name - Include Obj ID Relevant Pages		es		
	12			
Sign Off (Water)				
General Comments from Reviewer (Optional)				
Reviewed by				
Approval Status (select from drop down) Choose an item.				



#### ·WATERS: Choose an item.

Standard Questions	Date	DE Comments	Date	City Waters Comments (include any further information requests)
Is there capacity within the network for the development?				
Where <u>vested infrastructure is</u> proposed are you happy to accept vesting?				
Are any upgrades required to service the development?				
Where <u>land is</u> proposed to be vested are you happy to accept this land?				



Date	DE Comments
V. 2	



Date	City Waters Comments (include any further information requests)					



Specific Questions	Date	DE Comments	Date	City Waters Comments (include any further information requests)



Sign Off (Water)	
General Comments from Reviewer (Optional)	
Reviewed by	
Approval Status (select from drop down)	Choose an item.



## 10. Further Information Requests

#### Include responses and dates

1. Could the applicant please show the proposed water meter location on the scheme plan

Resolution: 28/11/2023 - Scheme plan updated to revision B

Could the applicant please provide comment on the proposed retaining wall and its interaction with any overland flow paths.

**Resolution:** 28/11/2023 – Commentary provided and Geotech report updated to show no overland flow paths will be blocked



### 11. Conclusion

Is the site suitable for development based on the information provided?

Choose an item.

Have you updated your timesheet?

Choose an item.

Have technical reports been sent to <a href="mailto:devplan@tauranga.govt.nz">devplan@tauranga.govt.nz</a>?

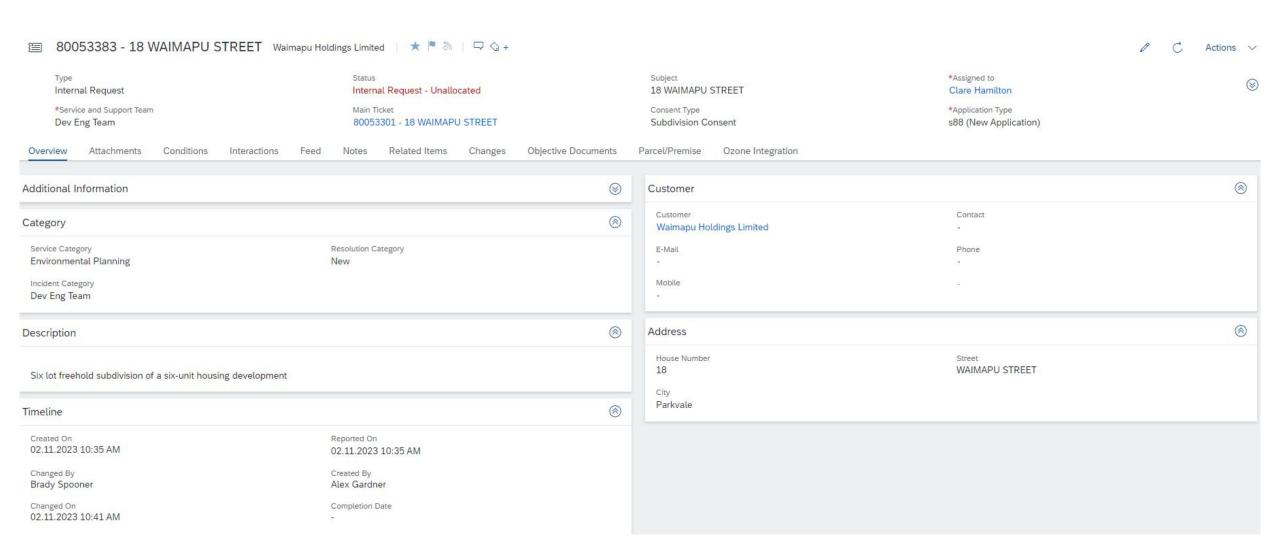
Choose an item.

Have you updated the table of contents?

Choose an item.

Recommended to issue consent -	Choose an item.	
Development Engineer -	Choose an item.	
Assessment Completion Date -	Click or tap to enter a date.	
Review Required? -	Choose an item.	
Reviewed by -	Click or tap here to enter text.	







80053383 - 18 WAIMAPU STREET Waimapu Holdings Limited | \* \* 3 | 🖵 🔾 + Subject \*Assigned to Туре Status Internal Request - Unallocated Internal Request 18 WAIMAPU STREET Clare Hamilton \*Service and Support Team Main Ticket \*Application Type Consent Type Dev Eng Team 80053301 - 18 WAIMAPU STREET Subdivision Consent s88 (New Application)



# Description

Six lot freehold subdivision of a six-unit housing development



Timeline

Created On
02.11.2023 10:35 AM

Changed By
Brady Spooner

Changed On
02.11.2023 10:41 AM

Reported On
02.11.2023 10:35 AM

Created By
Alex Gardner

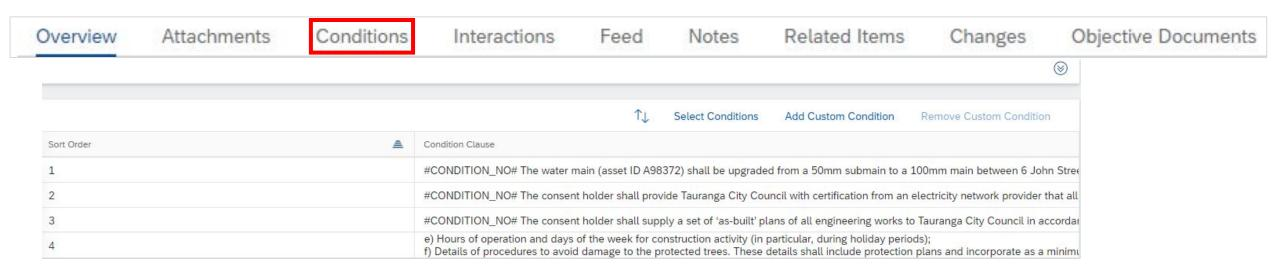
Completion Date
-



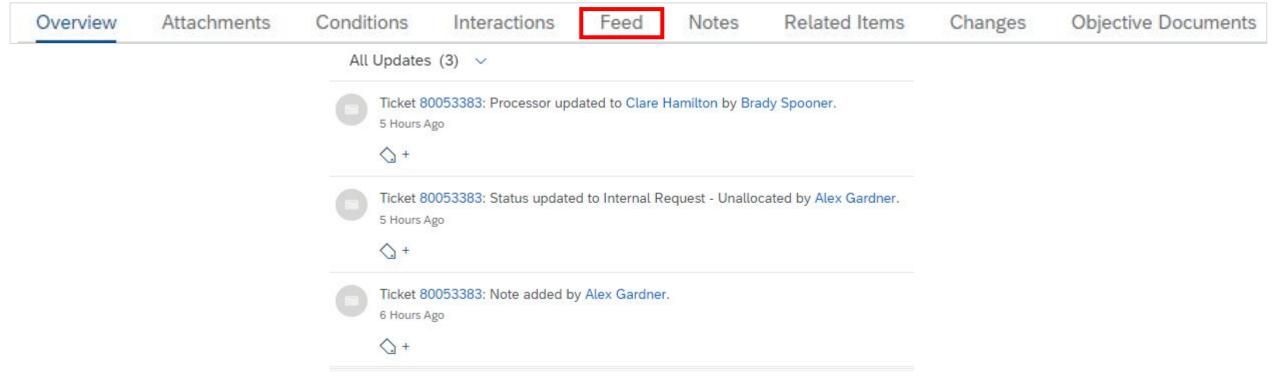


- Open
- Internal Request Unallocated
- Internal Request In Progress
- Internal Request Awaiting Information
- Internal Request More Info Requested
- Internal Request Completed











Overview Attachments Conditions Interactions Feed Notes Related Items Changes Objective Documents Internal Comment 16.01.2023 16:32 Clare Hamilton s92 response received was not complete. Have updated my DE report to resolve certain request but geotech and wastewater are still unresolved. 16.01.2023 16:30 Clare Hamilton Have reviewed the application and further information is required. Particularly concerned about the Stormwater disposal. Make sure you double check the s92 response and send to the asset managers



Attachments Conditions Interactions Feed Notes Related Items Changes Objective Documents Overview View in Objective Navigator View in Objective Browser Documents Files and Folders People Workflows Everything **Objective** id:qA632013 Search Help Results 1 - 10 of 12 searched at Nov 02, 2023 04:13pm objlive.tauranga.govt.nz Name Kind Parent Last Updated 📋 1 - RC80053301 - Application - AEE - Waimapu Holdings Limited - 18 Waimapu Street.pdf 💿 (A15247919) eDocument RC80053301 - 18 WAIMAPU STREET Oct 31, 2023 01:04pm

(A15247921)

(A15247924)

(A15247926)

(A15247927)

(A15247928)

(A15247929)

(A15247930)

(A15248171)

(A15259388)

**eDocument** 

eDocument

eDocument

eDocument

eDocument

eDocument

eDocument

eDocument

eDocument



Oct 31, 2023 12:44pm

Oct 31, 2023 12:44pm

Oct 31, 2023 12:45pm

Oct 31, 2023 01:34pm

Nov 02, 2023 12:26pm

RC80053301 - 18 WAIMAPU STREET

1 - RC80053301 - Application - Appendix 7 - Record of Title.pdf.pdf

1 - RC80053301 - Application - TCC Automated application form.msg

1 - RC80053301 - Application - Appendix 1 - Approved Architectural Plans.pdf.pdf

1 - RC80053301 - Application - Appendix 3 - Subdivision Scheme Plan.pdf.pdf

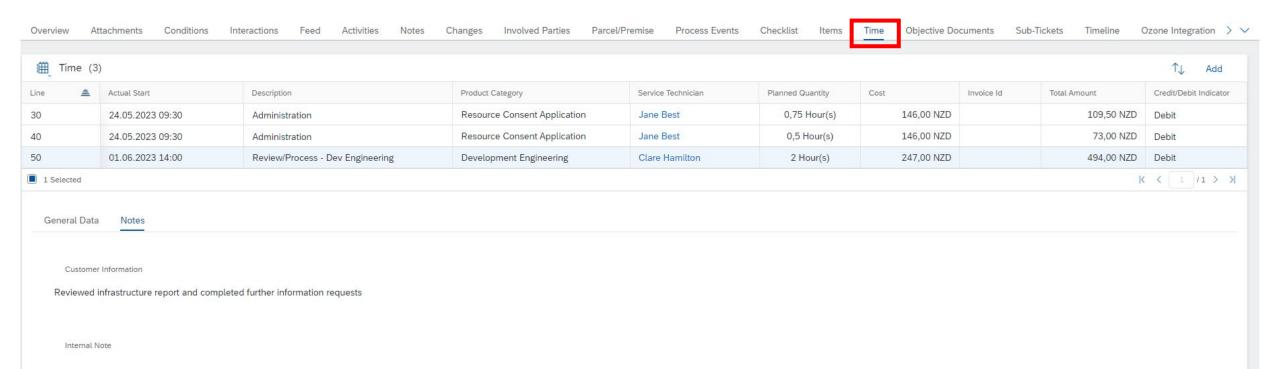
🖹 1 - RC80053301 - Application - Appendix 2 - RMA Change Compliance GF Plan.pdf.pdf 🔘

📋 1 - RC80053301 - Application - Appendix 5 - Geotechnical Assessment Report.pdf.pdf 🔘

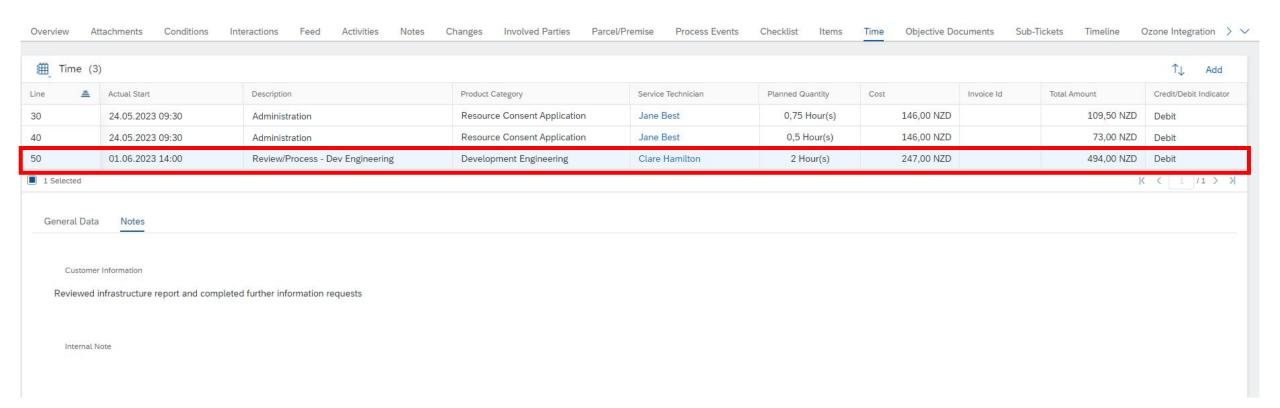
📋 1 - RC80053301 - Application - Appendix 4 - Civil Engineering Design Features Report.pdf.pdf 🔘

📋 1 - RC80053301 - Application - Appendix 6 - Power and Telecommunication Confirmation.pdf.pdf 💿

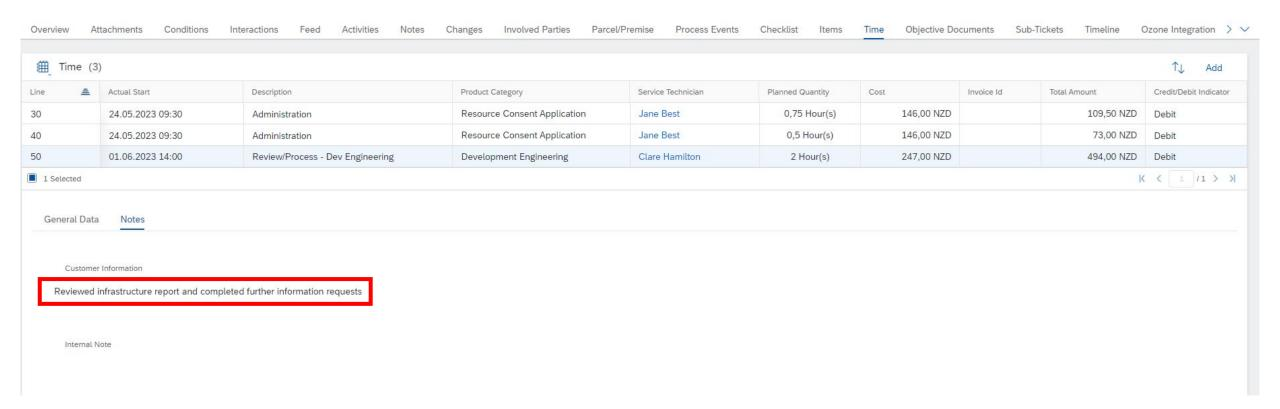
3 - RC80053301 - Development Engineering - subdivision Report - 18 WAIMAPU STREET.docx



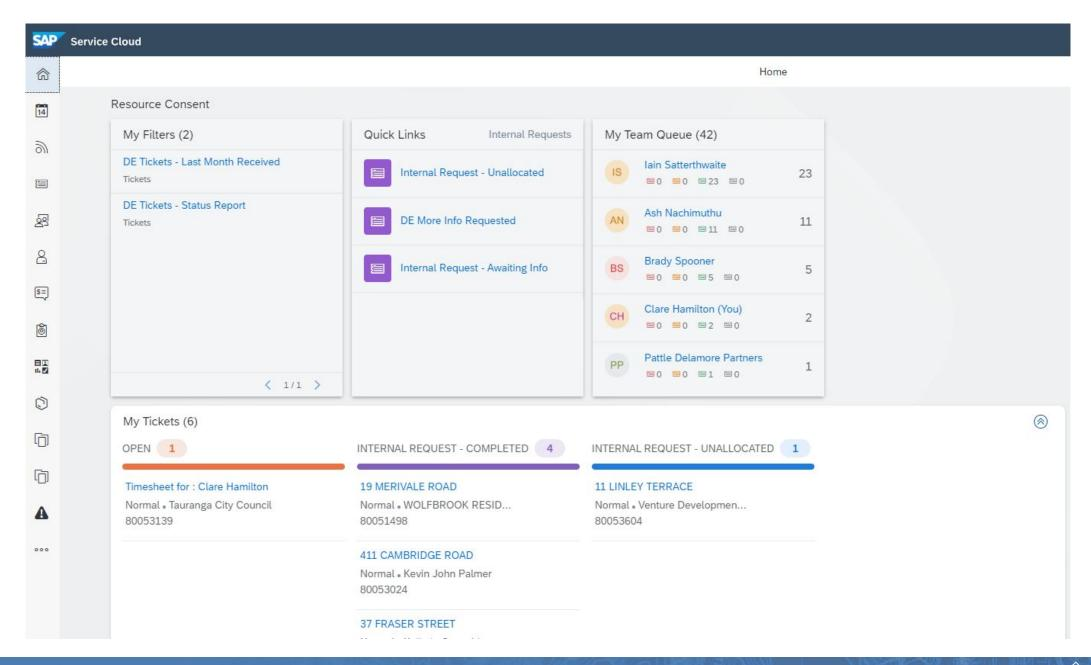




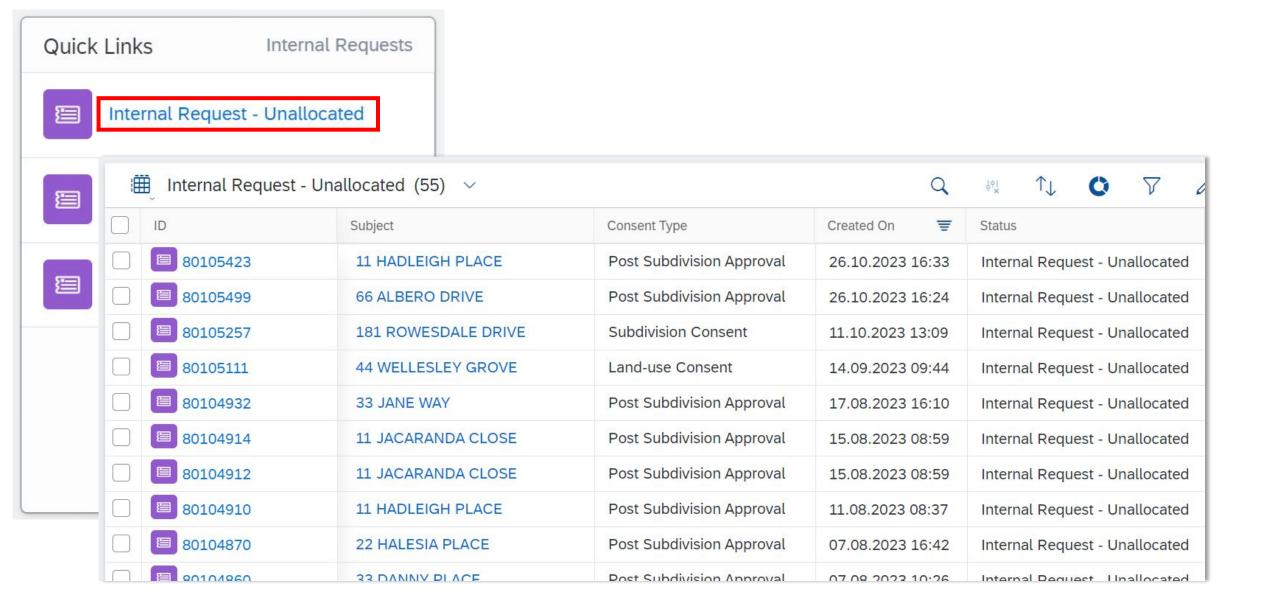














My Tickets (25)

INTERNAL REQUEST - COMPLETED 20

INTERNAL REQUEST - IN PROGRESS 2

INTERNAL REQUEST-DE MORE INF... 3

36 HIKUWAI PLACE

Normal . Vessel Works 80053386

35 PATERSON STREET

Normal • Valda May Wallace 80052958

214 VALE STREET

Normal . Therese Mary Marsh 80051216

**63 TOTARA STREET** 

Normal • 63 TOTARA LIMITED 80052082

211 MATAKOKIRI DRIVE

Normal . GREENWAY DEVELO ... 80052291

72 MILLERS ROAD

Normal . Her Majesty The Que... 80053385

26 AERODROME ROAD

Normal • Metalco Recyclers Li... 80050761

14 REDMOND STREET

Normal . Kainga Ora-Homes A... 80052055

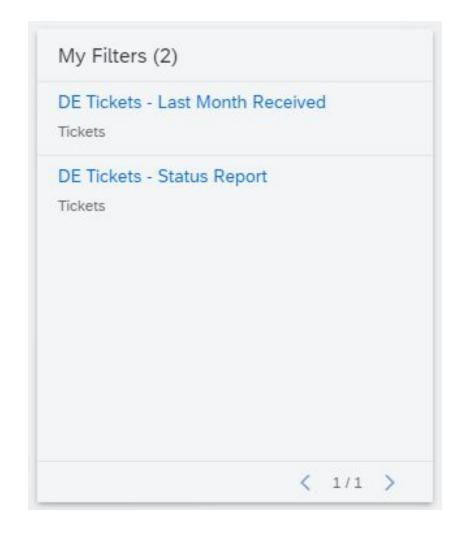
83 BOTANICAL ROAD

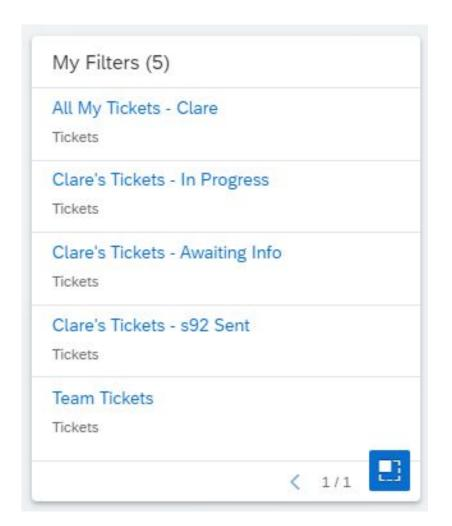
Normal • Prestige Bricklayers ... 80052100

93 HASTINGS ROAD

Normal . T & C Developments ... 80051089









#### LGOIMA Request – 123 John Street – Big Issues





Hi Clare

We have received a LGOIMA request from the developer at 123 John Street. The developer is disputing the amount of time taken to issue the consent and the review process of the stormwater and flooding aspects of the application in particular. The developer has therefore requested the following:

- 1. All correspondence, notes or reviews relating to engineering at the time of resource consent.
- 2. A timeline of the consent process including time taken for engineering reviews along with who was involved.
- 3. Records of <u>time spent</u> on the application by the Development Engineer and Planner
- 4. All records of site visits undertaken.
- 5. Dates the consent was submitted, issued, drawings approved, engineering signed off and inspections undertaken.
- 6. An outline of the process currently undertaken when assessing consents against engineering requirements.

Could you please collate this and send it through by Wednesday next week.

Many thanks

LGOIMA Team



